



Immingham Green Energy Terminal

TR030008

Volume 1

1.3 Guide to the Application

(Tracked)

Planning Act 2008

Regulation 5(2)(q)

Infrastructure Planning (Applications: Prescribed Forms and Procedure) Regulations 2009 (as amended)

<u>February</u> January

Infrastructure Planning

Planning Act 2008

The Infrastructure Planning (Applications: Prescribed Forms and Procedure) Regulations 2009 (as amended)

Immingham Green Energy Terminal Development Consent Order 2023

1.3 Guide to the Application

| Regulation Reference | APFP Regulation 5(2)(q) |
|--------------------------------------|--------------------------|
| Planning Inspectorate Case Reference | TR030008 |
| Application Document Reference | TR030008/APP/1.3 |
| Author | Associated British Ports |
| | Air Products BR |

| Version | Date | Status of Version |
|------------|-----------------------------|-------------------|
| Revision 1 | 21 September 2023 | DCO Application |
| Revision 2 | 19 December 03 January 2023 | DCO Application |
| Revision 3 | <u>06 February 2024</u> | DCO Application |







Table of contents

| C | ha | an | te | ۱ |
|------------------|----|-----|----|----|
| $\mathbf{\circ}$ | HC | Z P | LC | 71 |

| Ona | pter | Pages |
|------|--|-------|
| | | J |
| 1 | Introduction | 1 |
| 2 | Purpose of this Guide to the Application | 2 |
| 3 | Application Document Schedule | 3 |
| Tabl | les | |
| Tabl | le 1: Application Document Schedule | 3 |



1 Introduction

- 1.1.1 This Guide to the Application accompanies an application submitted by Associated British Ports ("ABP", or "the Applicant") to the Secretary of State for Transport for development consent to construct and facilitate the operation of a multi-user liquid bulk green energy terminal, the Immingham Green Energy Terminal ("IGET") and an associated hydrogen production facility on the eastern side of the Port of Immingham (collectively the "Project"), under the provisions of section 37 of the Planning Act 2008 ("PA 2008") for a Development Consent Order ("DCO"). The IGET is classified as a Nationally Significant Infrastructure Project under section 14(1)(j), 24(2) and 24(3)(c) of the PA 2008 and the associated hydrogen production facility and landside works are classed as associated development under section 115 of the PA 2008.
- 1.1.2 This Guide to the Application has been prepared in accordance with Regulation 5(2)(q) of the Infrastructure Planning (Applications: Prescribed Forms and Procedure) Regulations 2009 ("APFP Regulations") as a document which ABP considers necessary to support the application. The following section explains the purpose of this document in the context of the DCO application.



2 Purpose of this Guide to the Application

- 2.1.1 This Guide to the Application provides an overview of the documents that have been prepared in order to satisfy the APFP Regulations, the Infrastructure Planning (Environmental Impact Assessment) Regulations 2017 and section 37 of the PA 2008.
- 2.1.2 Regulation 5 of the APFP Regulations sets out the documents that all DCO applications must include. It also provides in Regulation 5(2)(q) for the submission of 'any other documents considered necessary to support the application' as well as at Regulation 5(2)(o) for 'any other plans, drawings and sections necessary to describe the proposals. Regulation 6 of the APFP Regulations sets out the specific documentation required in support of DCO applications for particular types of development, including the construction or alteration of harbour facilities. This document provides a full list of documents prepared to meet the requirements of Regulation 5 and 6 of the APFP Regulations.
- 2.1.3 This Guide to the Application is a live document that will be updated as part of the Applicant's submission for each Examination deadline, where requested by the Examining Authority ("ExA") both to capture the latest versions of updated documents and to record new documents submitted as part of the Examination.



3 Application Document Schedule


Table 1: Application Document Schedule

| Document Title | Application Document Reference | APFP Reference | Version | Submission Date | Planning Inspectorate Document Reference |
|---|--------------------------------|--------------------|------------|---------------------------------------|---|
| Section 1 – Application Informat | ion | | | | |
| Application Form (Signed) | TR030008/APP/1.1 | 5(1) | 1 | 21 September 2023 | APP-001 |
| Application Form (Unsigned) | TR030008/APP/1.1 | <u>5(1)</u> | 1 | 21 September 2023 | APP-002 |
| Introduction to the Application | TR030008/APP/1.2 | 5(2)(q) | 1 | 21 September 2023 | APP- <u>003</u> 002 |
| Guide to the Application | TR030008/APP/1.3 | 5(2)(q) | 1 | 21 September 2023 | APP- <u>004</u> 003 |
| Guide to the Application (Clean) | TR030008/APP/1.3 | 5(2)(q) | 2 | 19 December 202303 January 2024 | AS-010 |
| Guide to the Application (Comparison) | TR030008/APP/1.3 | 5(2)(q) | 2 | 19 December 2023 | <u>AS-003</u> |
| Guide to the Application (CleanTracked) | TR030008/APP/1.3 | 5(2)(q) | <u>3</u> 2 | 6 February03 January- 2024 | |






| Document Title | Application Document Reference | APFP Reference | Version | Submission Date | Planning Inspectorate Document Reference |
|--|-----------------------------------|--------------------|------------|--|---|
| Guide to the Application (Tracked)Cover Letter | TR030008/APP/1. <u>3</u> 4 | 5(2)(q) | <u>3</u> 4 | 6 February 202421 September 2023 | APP-004 |
| Application Cover Letter and s55 checklist | TR030008/APP/1.4 | 5(2)(q) | 1 | 21 September 2023 | APP-005 |
| Application Index | TR030008/APP/1.5 | 5(2)(q) | 1 | 21 September 2023 | |
| Section 2: Draft Development Co | nsent Order and Related Documents | | | | |
| Draft Development Consent Order | TR030008/APP/2.1 | 5(2)(b) | 1 | 21 September 2023 | APP-006 |
| Explanatory Memorandum | TR030008/APP/2.2 | 5(2)(c) | 1 | 21 September 2023 | APP-007 |
| Draft Development Consent Order (Clean) Validation Report | TR030008/APP/2. <u>1</u> 3 | 5(2)(b) | <u>2</u> 4 | 6 February 2024 21 September 2023 | |
| Draft Development Consent Order (Tracked) | TR030008/APP/2.1 | <u>5(2)(b)</u> | 2 | 6 February 2024 | |
| Explanatory Memorandum (Clean) | TR030008/APP/2.2 | <u>5(2)(c)</u> | 2 | 6 February 2024 | |





| Document Title | Application Document Reference | APFP Reference | Version | Submission Date | Planning Inspectorate Document Reference |
|--|--------------------------------|--------------------|---------|---------------------------------------|---|
| Explanatory Memorandum (Tracked) | TR030008/APP/2.2 | <u>5(2)(c)</u> | 2 | 6 February 2024 | |
| Section 3: Land and Compulsory | Acquisition Information | | | | |
| Book of Reference (parts 1-5) | TR030008/APP/3.1 | 5(2)(d) | 1 | 21 September 2023 | APP-008 |
| Statement of Reasons | TR030008/APP/3.2 | 5(2)(h) | 4 | 21 September 2023 | APP-009 |
| Statement of Reasons (Clean) | TR030008/APP/3.2 | 5(2)(h) | 2 | 19 December 202303 January 2024 | <u>AS-008</u> |
| Statement of Reasons (ComparisonTracked) | TR030008/APP/3.2 | 5(2)(h) | 2 | 19 December 202303 January 2024 | AS-001 |
| Funding Statement | TR030008/APP/3.3 | 5(2)(h) | 1 | 21 September 2023 | APP-010 |
| Section 4: Plans, Drawings and Sections | | | | | |
| Location Plan | TR030008/APP/4.1 | 5(2)(0) | 1 | 21 September 2023 | APP-011 |
| Works Plans | TR030008/APP/4.2 | 5(2)(j) | 1 | 21 September 2023 | APP-012 |





| Document Title | Application Document Reference | APFP Reference | Version | Submission Date | Planning Inspectorate Document Reference |
|---|--------------------------------|--------------------|---------|----------------------|---|
| Works Plans | TR030008/APP/4.2 | 5(2)(j) | 2 | 19 December 2023 | AS-002 |
| Illustrative Layouts | TR030008/APP/4.3 | 5(2)(0) | 1 | 21 September 2023 | APP-013 |
| Illustrative Sections and Elevations | TR030008/APP/4.4 | 5(2)(0) | 1 | 21 September 2023 | APP-014 |
| Land Plans | TR030008/APP/4.5 | 5(2)(i) & 5(2)(n) | 1 | 21 September 2023 | APP-015 |
| Street Works and Accesses Plan | TR030008/APP/4.6 | 5(2)(k) | 1 | 21 September 2023 | APP-016 |
| Stopping Up and Restriction of Use of Streets and Public Rights of Way Plan | TR030008/APP/4.7 | 5(2)(k) | 1 | 21 September 2023 | APP-017 |
| Traffic Regulations Measures Plan | TR030008/APP/4.8 | 5(2)(0) | 4 | 21 September 2023 | APP-018 |
| Traffic Regulations Measures Plan | TR030008/APP/4.8 | 5(2)(0) | 2 | 303 January 2024 | AS-009 |
| Plan of Potentially Affected Hedgerows and Trees Subject to Preservation Orders | TR030008/APP/4.9 | 5(2)(0) | 1 | 21 September 2023 | APP-019 |





| Document Title | Application Document Reference | APFP Reference | Version | Submission Date | Planning Inspectorate Document Reference |
|---|--------------------------------|-------------------|---------|-----------------------------------|---|
| Plan of Potentially Affected Hedgerows and Trees Subject to Preservation Orders | ΓR030008/APP/4.9 | <u>5(2)(o)</u> | 2 | <u>19 December</u> <u>2023</u> | <u>AS-013</u> |
| Statutory and Non-statutory Nature Conservation Plans | TR030008/APP/4.10 | 5(2)(I) | 1 | 21 September 2023 | APP-020 |
| Historic Environment Plans | TR030008/APP/4.11 | 5(2)(m) | 1 | 21 September 2023 | APP-021 |
| Section 5: Consultation and Eng | agement | | | | |
| Consultation Report | TR030008/APP/5.1 | 5(2)(q) | 1 | 21 September 2023 | APP-022 |
| Consultation Report: Appendix A: First Statement of Community Consultation (SoCC) | TR030008/APP/5. <u>2</u> 4 | 5(2)(q) | 1 | 21 September 2023 | APP-023 |
| Consultation Report: Appendix B: Second Statement of Community Consultation (SoCC) | TR030008/APP/5. <u>2</u> 4 | 5(2)(q) | 1 | 21 September 2023 | APP-024 |
| Consultation Report: Appendix C: Section 47 Consultation supporting documents – first Statutory Consultation | TR030008/APP/5. <u>2</u> 4 | 5(2)(q) | 1 | 21 September 2023 | APP-025 |
| Consultation Report: Appendix D: Section 47 Consultation | TR030008/APP/5. <u>2</u> 4 | 5(2)(q) | 1 | 21 September 2023 | APP-026 |





| Document Title | Application Document Reference | APFP Reference | Version | Submission Date | Planning Inspectorate Document Reference |
|--|--------------------------------|-------------------|---------|----------------------|---|
| supporting documents – second Statutory Consultation | | | | | |
| Consultation Report: Appendix E: List of consultees: first Statutory Consultation | TR030008/APP/5. <u>2</u> 4 | 5(2)(q) | 1 | 21 September 2023 | APP-027 |
| Consultation Report: Appendix F: List of consultees: second Statutory Consultation | TR030008/APP/5. <u>2</u> 4 | 5(2)(q) | 1 | 21 September 2023 | APP-028 |
| Consultation Report: Appendix G: Preliminary Environmental Impact Statement (PEIR) | TR030008/APP/5. <u>2</u> 4 | 5(2)(q) | 1 | 21 September 2023 | APP-029 |
| Consultation Report: Appendix H: First Statutory Consultation | TR030008/APP/5. <u>2</u> 4 | 5(2)(q) | 1 | 21 September 2023 | APP-030 (Part 1) and APP-031 (Part 2) |
| Consultation Report: Appendix I: Section 46 Notification: first Statutory Consultation | TR030008/APP/5.2 | 5(2)(q) | 1 | 21 September 2023 | APP-032 |
| Consultation Report: Appendix J: PEIR Addendum | TR030008/APP/5. <u>2</u> 4 | 5(2)(q) | 1 | 21 September 2023 | APP-033 |
| Consultation Report: Appendix K: Second Statutory Consultation | TR030008/APP/5. <u>2</u> 4 | 5(2)(q) | 1 | 21 September 2023 | APP-034 |






| Document Title | Application Document Reference | APFP Reference | Version | Submission Date | Planning Inspectorate Document Reference | |
|---|--------------------------------|-------------------|---------|----------------------|---|--|
| Consultation Report: Appendix L: Section 46 Notification: second Statutory Consultation | TR030008/APP/5. <u>2</u> 4 | 5(2)(q) | 1 | 21 September 2023 | APP-035 | |
| Consultation Report: Appendix M: Ongoing Engagement | TR030008/APP/5. <u>2</u> 4 | 5(2)(q) | 1 | 21 September 2023 | APP-036 (Part 1) and APP-037 (Part 2) | |
| Consultation Report: Appendix N: EIA Regulations Notification | TR030008/APP/5. <u>2</u> 4 | 5(2)(q) | 1 | 21 September 2023 | APP-038 | |
| Consultation Report: Appendix O: EIA Regulation Notification Consultation | TR030008/APP/5. <u>2</u> 4 | 5(2)(q) | 1 | 21 September 2023 | APP-039 | |
| Appendix P: Response tables: First Statutory Consultation | TR030008/APP/5. <u>2</u> 4 | 5(2)(q) | 1 | 21 September 2023 | APP-040 | |
| Appendix Q: Response tables: Second Statutory Consultation | TR030008/APP/5. <u>2</u> 4 | 5(2)(q) | 1 | 21 September 2023 | APP-041 | |
| Section 6: Environmental Statement and Environmental Management Plans | | | | | | |
| Environmental Statement Non- Technical Summary | TR030008/APP/6.1 | 5(2)(a) | 1 | 21 September 2023 | APP-042 | |
| Environmental Statement – Chapter 1: Introduction | TR030008/APP/6.2 | 5(2)(a) | 1 | 21 September 2023 | APP-043 | |





| Document Title | Application Document Reference | APFP Reference | Version | Submission Date | Planning Inspectorate Document Reference |
|--|--------------------------------|-------------------|---------|----------------------|---|
| Environmental Statement – Chapter 2: The Project | TR030008/APP/6.2 | 5(2)(a) | 1 | 21 September 2023 | APP-044 |
| Environmental Statement – Chapter 3: Need and Alternatives | TR030008/APP/6.2 | 5(2)(a) | 1 | 21 September 2023 | APP-045 |
| Environmental Statement – Chapter 4: Legislative and Consenting Framework | TR030008/APP/6.2 | 5(2)(a) | 1 | 21 September 2023 | APP-046 |
| Environmental Statement – Chapter 5: EIA Process | TR030008/APP/6.2 | 5(2)(a) | 1 | 21 September 2023 | APP-047 |
| Environmental Statement – Chapter 6: Air Quality | TR030008/APP/6.2 | 5(2)(a) | 1 | 21 September 2023 | APP-048 |
| Environmental Statement – Chapter 7: Noise and Vibration | TR030008/APP/6.2 | 5(2)(a) | 1 | 21 September 2023 | APP-049 |
| Environmental Statement – Chapter 8: Nature Conservation (Terrestrial Ecology) | TR030008/APP/6.2 | 5(2)(a) | 1 | 21 September 2023 | APP-050 |
| Environmental Statement – Chapter 9: Nature Conservation (Marine Ecology) | TR030008/APP/6.2 | 5(2)(a) | 1 | 21 September 2023 | APP-051 |
| Environmental Statement – Chapter 10: Ornithology | TR030008/APP/6.2 | 5(2)(a) | 1 | 21 September 2023 | APP-052 |





| Document Title | Application Document Reference | APFP Reference | Version | Submission Date | Planning Inspectorate Document Reference |
|--|--------------------------------|-------------------|---------|----------------------|---|
| Environmental Statement – Chapter 11: Traffic and Transport | TR030008/APP/6.2 | 5(2)(a) | 1 | 21 September 2023 | APP-053 |
| Environmental Statement – Chapter 12: Marine Transport and Navigation | TR030008/APP/6.2 | 5(2)(a) | 1 | 21 September 2023 | APP-054 |
| Environmental Statement – Chapter 13: Landscape and Visual Impact | TR030008/APP/6.2 | 5(2)(a) | 1 | 21 September 2023 | APP-055 |
| Environmental Statement – Chapter 14: Historic Environment (Terrestrial) | TR030008/APP/6.2 | 5(2)(a) | 1 | 21 September 2023 | APP-056 |
| Environmental Statement – Chapter 15: Historic Environment (Marine) | TR030008/APP/6.2 | 5(2)(a) | 1 | 21 September 2023 | APP-057 |
| Environmental Statement – Chapter 16: Physical Processes | TR030008/APP/6.2 | 5(2)(a) | 1 | 21 September 2023 | APP-058 |
| Environmental Statement – Chapter 17: Marine Water and Sediment Quality | TR030008/APP/6.2 | 5(2)(a) | 1 | 21 September 2023 | APP-059 |
| Environmental Statement – Chapter 18: Water Use, Water Quality, Coastal Protection, Flood Risk and Drainage | TR030008/APP/6.2 | 5(2)(a) | 1 | 21 September 2023 | APP-060 |





| Document Title | Application Document Reference | APFP Reference | Version | Submission Date | Planning Inspectorate Document Reference |
|--|--------------------------------|-------------------|---------|----------------------|---|
| Environmental Statement – Chapter 19: Climate Change | TR030008/APP/6.2 | 5(2)(a) | 1 | 21 September 2023 | APP-061 |
| Environmental Statement – Chapter 20: Materials and Waste | TR030008/APP/6.2 | 5(2)(a) | 1 | 21 September 2023 | APP-062 |
| Environmental Statement – Chapter 21: Ground Conditions and Land Quality | TR030008/APP/6.2 | 5(2)(a) | 1 | 21 September 2023 | APP-063 |
| Environmental Statement – Chapter 22: Major Accidents and Disasters | TR030008/APP/6.2 | 5(2)(a) | 1 | 21 September 2023 | APP-064 |
| Environmental Statement – Chapter 23: Socio-Economics | TR030008/APP/6.2 | 5(2)(a) | 1 | 21 September 2023 | APP-065 |
| Environmental Statement – Chapter 24: Human Health and Wellbeing | TR030008/APP/6.2 | 5(2)(a) | 1 | 21 September 2023 | APP-066 |
| Environmental Statement – Chapter 25: Cumulative and In- Combination Effects | TR030008/APP/6.2 | 5(2)(a) | 1 | 21 September 2023 | APP-067 |
| Environmental Statement – Chapter 26: Summary of Likely Significant Effects | TR030008/APP/6.2 | 5(2)(a) | 1 | 21 September 2023 | APP-068 |






| Document Title | Application Document Reference | APFP Reference | Version | Submission Date | Planning Inspectorate Document Reference |
|--|--------------------------------|-------------------|---------|----------------------|---|
| ES Figure 1.1 Site Location Plan | TR030008/APP/6.3 | 5(2)(a) | 1 | 21 September 2023 | APP-069 |
| ES Figure 2.1 Site and Surrounding Environment | TR030008/APP/6.3 | 5(2)(a) | 1 | 21 September 2023 | APP-070 |
| ES Figure 2.2 Site Boundary and Administrative Context | TR030008/APP/6.3 | 5(2)(a) | 1 | 21 September 2023 | APP-071 |
| ES Figure 2.3 Work Areas | TR030008/APP/6.3 | 5(2)(a) | 1 | 21 September 2023 | APP-072 |
| ES Figure 2.4 Site Boundary Changes between EIA Scoping Report (August 2022) and the Application (September 2023) | TR030008/APP/6.3 | 5(2)(a) | 1 | 21 September 2023 | APP-073 |
| ES Figure 2.5 Illustrative Project Layout | TR030008/APP/6.3 | 5(2)(a) | 1 | 21 September 2023 | APP-074 |
| ES Figure 2.6 Indicative Project Phasing Plan | TR030008/APP/6.3 | 5(2)(a) | 1 | 21 September 2023 | APP-075 |
| ES Figure 2.7 Indicative Area of Capital Dredge | TR030008/APP/6.3 | 5(2)(a) | 1 | 21 September 2023 | APP-076 |
| ES Figure 3.1 Water Depths of 7m Below Chart Datum | TR030008/APP/6.3 | 5(2)(a) | 1 | 21 September 2023 | APP-077 |





| Document Title | Application Document Reference | APFP Reference | Version | Submission Date | Planning Inspectorate Document Reference |
|--|--------------------------------|-------------------|---------|----------------------|---|
| ES Figure 6.1 Air Quality Study Area | TR030008/APP/6.3 | 5(2)(a) | 1 | 21 September 2023 | APP-078 |
| ES Figure 6.2 Construction Phase Air Quality Assessment | TR030008/APP/6.3 | 5(2)(a) | 1 | 21 September 2023 | APP-079 |
| ES Figure 6.3 A1 Operational Phase Air Quality Assessment Concentrations and Deposition Rates (MARPOL Tier III) | TR030008/APP/6.3 | 5(2)(a) | 1 | 21 September 2023 | APP-080 |
| ES Figure 6.3 A2 Operational Phase Air Quality Assessment Impacts (MARPOL Tier III) | TR030008/APP/6.3 | 5(2)(a) | 1 | 21 September 2023 | APP-081 |
| ES Figure 6.3 A3 Operational Phase Air Quality Assessment Concentrations and Deposition Rates (MARPOL Tier II) | TR030008/APP/6.3 | 5(2)(a) | 1 | 21 September 2023 | APP-082 |
| ES Figure 6.3 A4 Operational Phase Air Quality Assessment Impacts (MARPOL Tier II) | TR030008/APP/6.3 | 5(2)(a) | 1 | 21 September 2023 | APP-083 |
| ES Figure 7.1 Sound Monitoring Locations | TR030008/APP/6.3 | 5(2)(a) | 1 | 21 September 2023 | APP-084 |
| ES Figure 9.1 Project Subtidal Benthic Sampling Stations | TR030008/APP/6.3 | 5(2)(a) | 1 | 21 September 2023 | APP-085 |





| Document Title | Application Document Reference | APFP Reference | Version | Submission Date | Planning Inspectorate Document Reference |
|--|--------------------------------|------------------------|---------|----------------------|---|
| ES Figure 9.2 Internationally and nationally designated Conservation sites | TR030008/APP/6.3 | 5(2)(a) and 5(2)(l) | 1 | 21 September 2023 | APP-086 |
| ES Figure 9.3 Spawning and Nursery Grounds of Commercial Fish Species | TR030008/APP/6.3 | 5(2)(a) | 1 | 21 September 2023 | APP-087 |
| ES Figure 9.4 TrAC Fish Monitoring Stations in the Vicinity of the Project | TR030008/APP/6.3 | 5(2)(a) | 1 | 21 September 2023 | APP-088 |
| ES Figure 9.5 Annual Grey Seal Pup Counts at Donna Nook | TR030008/APP/6.3 | 5(2)(a) | 1 | 21 September 2023 | APP-089 |
| ES Figure 9.6 Aerial Counts of Grey Seals at Donna Nook | TR030008/APP/6.3 | 5(2)(a) | 1 | 21 September 2023 | APP-090 |
| Figure 9.7 Harbour Porpoise Sightings in the Humber Estuary Since 2000 | TR030008/APP/6.3 | 5(2)(a) | 1 | 21 September 2023 | APP-091 |
| ES Figure 10.1 Monitoring Locations of Coastal Waterbird Surveys in the Vicinity of the Project | TR030008/APP/6.3 | 5(2)(a) | 1 | 21 September 2023 | APP-092 |
| ES Figure 10.2 Internationally and Nationally Designated Conservation Sites | TR030008/APP/6.3 | 5(2)(a) and 5(2)(l) | 1 | 21 September 2023 | APP-093 |



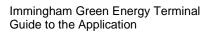


| Document Title | Application Document Reference | APFP Reference | Version | Submission Date | Planning Inspectorate Document Reference |
|--|--------------------------------|-------------------|---------|----------------------|---|
| ES Figure 10.3 The 5 Year Mean Peak Number of Birds in Sector C During Different Winter Months | TR030008/APP/6.3 | 5(2)(a) | 1 | 21 September 2023 | APP-094 |
| ES Figure 10.4 The Broad Distribution of Coastal Waterbirds in Sector C | TR030008/APP/6.3 | 5(2)(a) | 1 | 21 September 2023 | APP-095 |
| ES Figure 10.5 Predicted Noise Levels During Marine Piling | TR030008/APP/6.3 | 5(2)(a) | 1 | 21 September 2023 | APP-096 |
| ES Figure 10.6 The Potential Disturbance Buffer that has been applied to the Assessment | TR030008/APP/6.3 | 5(2)(a) | 1 | 21 September 2023 | APP-097 |
| ES Figure 11.1 Study Location | TR030008/APP/6.3 | 5(2)(a) | 1 | 21 September 2023 | APP-098 |
| ES Figure 11.2 Local Highway Network Plan | TR030008/APP/6.3 | 5(2)(a) | 1 | 21 September 2023 | APP-099 |
| ES Figure 11.3 Public Rights of Way (PRoW) Network | TR030008/APP/6.3 | 5(2)(a) | 1 | 21 September 2023 | APP-100 |
| ES Figure 11.4 Traffic Accident Locations | TR030008/APP/6.3 | 5(2)(a) | 1 | 21 September 2023 | APP-101 |
| ES Figure 11.5 HGV Routeing to Site | TR030008/APP/6.3 | 5(2)(a) | 1 | 21 September 2023 | APP-102 |





| Document Title | Application Document Reference | APFP Reference | Version | Submission Date | Planning Inspectorate Document Reference |
|--|--------------------------------|-------------------|---------|----------------------|---|
| ES Figure 12.1 Project Overview | TR030008/APP/6.3 | 5(2)(a) | 1 | 21 September 2023 | APP-103 |
| ES Figure 12.2 Detailed View (Port of Immingham) | TR030008/APP/6.3 | 5(2)(a) | 1 | 21 September 2023 | APP-104 |
| ES Figure 12.3 AIS Data Tracks by Type (May 2022) | TR030008/APP/6.3 | 5(2)(a) | 1 | 21 September 2023 | APP-105 |
| ES Figure 12.4 AIS Data Tracks - Recreational Activity (12 Months) | TR030008/APP/6.3 | 5(2)(a) | 1 | 21 September 2023 | APP-106 |
| ES Figure 12.5 Vessel Densities | TR030008/APP/6.3 | 5(2)(a) | 1 | 21 September 2023 | APP-107 |
| ES Figure 13.1 Project Location and Study Area | TR030008/APP/6.3 | 5(2)(a) | 1 | 21 September 2023 | APP-108 |
| ES Figure 13.2 Zone of Theoretical Visibility – Bare Earth | TR030008/APP/6.3 | 5(2)(a) | 1 | 21 September 2023 | APP-109 |
| ES Figure 13.3 Zone of Theoretical Visibility – Visual Screening | TR030008/APP/6.3 | 5(2)(a) | 1 | 21 September 2023 | APP-110 |
| ES Figure 13.4 Landscape Character Areas – National and Regional | TR030008/APP/6.3 | 5(2)(a) | 1 | 21 September 2023 | APP-111 |






| Document Title | Application Document Reference | APFP Reference | Version | Submission Date | Planning Inspectorate Document Reference |
|---|--------------------------------|------------------------|---------|----------------------|---|
| ES Figure 13.5 Landscape Character Areas – Local | TR030008/APP/6.3 | 5(2)(a) | 1 | 21 September 2023 | APP-112 |
| ES Figure 13.6 Designations | TR030008/APP/6.3 | 5(2)(a) and 5(2)(l) | 1 | 21 September 2023 | APP-113 |
| ES Figure 13.7 Viewpoint Locations | TR030008/APP/6.3 | 5(2)(a) | 1 | 21 September 2023 | APP-114 |
| ES Figure 13.8.1 to 13.8.13 Summer Viewpoint Photography | TR030008/APP/6.3 | 5(2)(a) | 1 | 21 September 2023 | APP-115 |
| ES Figure 13.9.1 to 13.9.13 Winter Viewpoint Photography | TR030008/APP/6.3 | 5(2)(a) | 1 | 21 September 2023 | APP-116 |
| ES Figure 13.10.1 to 13.10.6 Photomontages | TR030008/APP/6.3 | 5(2)(a) | 1 | 21 September 2023 | APP-117 |
| ES Figure 14.1 Location of Designated Assets | TR030008/APP/6.3 | 5(2)(a) and 5(2)(m) | 1 | 21 September 2023 | APP-118 |
| ES Figure 14.2 Non-designated Heritage Assets | TR030008/APP/6.3 | 5(2)(a) and 5(2)(m) | 1 | 21 September 2023 | APP-119 |
| ES Figure 14.3 Historic Landscape Character | TR030008/APP/6.3 | 5(2)(a) | 1 | 21 September 2023 | APP-120 |
| ES Figure 15.1 Site Location and Study Area | TR030008/APP/6.3 | 5(2)(a) | 1 | 21 September 2023 | APP-121 |






| Document Title | Application Document Reference | APFP Reference | Version | Submission Date | Planning Inspectorate Document Reference |
|---|--------------------------------|-------------------|---------|----------------------|---|
| ES Figure 15.2 Palaeogeographic features of archaeological potential | TR030008/APP/6.3 | 5(2)(a) | 1 | 21 September 2023 | APP-122 |
| ES Figure 15.3 Palaeogeographic Feature Data Examples | TR030008/APP/6.3 | 5(2)(a) | 1 | 21 September 2023 | APP-123 |
| ES Figure 15.4 Seabed features of archaeological potential | TR030008/APP/6.3 | 5(2)(a) | 1 | 21 September 2023 | APP-124 |
| ES Figure 15.5 Data Examples of Seabed Features | TR030008/APP/6.3 | 5(2)(a) | 1 | 21 September 2023 | APP-125 |
| ES Figure 16.1 Regional Setting within wider Humber | TR030008/APP/6.3 | 5(2)(a) | 1 | 21 September 2023 | APP-126 |
| ES Figure 16.2 Bathymetric Data across Project Site | TR030008/APP/6.3 | 5(2)(a) | 1 | 21 September 2023 | APP-127 |
| ES Figure 16.3 Current and Wave Rose for the Site from the Project Survey Data | TR030008/APP/6.3 | 5(2)(a) | 1 | 21 September 2023 | APP-128 |
| ES Figure 16.4 Particle Size Distribution ("PSD") across Project Sute and Disposal Grounds | TR030008/APP/6.3 | 5(2)(a) | 1 | 21 September 2023 | APP-129 |
| ES Figure 16.5 Project Scheme Elements | TR030008/APP/6.3 | 5(2)(a) | 1 | 21 September 2023 | APP-130 |






| Document Title | Application Document Reference | APFP Reference | Version | Submission Date | Planning Inspectorate Document Reference |
|--|--------------------------------|-------------------|---------|----------------------|---|
| ES Figure 16.6 Maximum Suspended Sediment Concentrations ("SSC") and Sedimentation from Full Dredge and Disposal Volumes | TR030008/APP/6.3 | 5(2)(a) | 1 | 21 September 2023 | APP-131 |
| ES Figure 16.7 Excess SSC (top) and sedimentation (bottom) at locations up- (left) and downestuary (right) | TR030008/APP/6.3 | 5(2)(a) | 1 | 21 September 2023 | APP-132 |
| ES Figure 16.8 Instantaneous Excess SSC (top) and Sedimentation (bottom) following discrete disposal events | TR030008/APP/6.3 | 5(2)(a) | 1 | 21 September 2023 | APP-133 |
| ES Figure 16.9 Baseline (top) and predicted change (bottom) in peak ebb (left) and flood (right) spring tide | TR030008/APP/6.3 | 5(2)(a) | 1 | 21 September 2023 | APP-134 |
| ES Figure 16.10 Timeseries of changes to flows and bed shear stress for sited P1, P2, P3 and P4 | TR030008/APP/6.3 | 5(2)(a) | 1 | 21 September 2023 | APP-135 |
| ES Figure 16.11 Timeseries of changes to flows and bed shear stress for sites P5, P7, P8 and P9 | TR030008/APP/6.3 | 5(2)(a) | 1 | 21 September 2023 | APP-136 |





| Document Title | Application Document Reference | APFP Reference | Version | Submission Date | Planning Inspectorate Document Reference |
|--|--------------------------------|-------------------|---------|----------------------|---|
| ES Figure 16.12 Timeseries of changes to flows and bed shear stress for sites P6, P10, P11 and P12 | TR030008/APP/6.3 | 5(2)(a) | 1 | 21 September 2023 | APP-137 |
| ES Figure 16.13 Baseline (top) and predicted change (bottom) in peak ebb (left) and flood (right) spring tide with vessel on-berth | TR030008/APP/6.3 | 5(2)(a) | 1 | 21 September 2023 | APP-138 |
| ES Figure 16.14 Predicted difference (to baseline) in bed thickness change over a mean spring neap cycle | TR030008/APP/6.3 | 5(2)(a) | 1 | 21 September 2023 | APP-139 |
| ES Figure 16.15 Predicted change to 0.5-yr Hs from northeast (top) and east (bottom) | TR030008/APP/6.3 | 5(2)(a) | 1 | 21 September 2023 | APP-140 |
| ES Figure 16.16 Predicted change to 0.5-yr Hs from southeast (top) and to 50-year Hs from northeast (bottom) | TR030008/APP/6.3 | 5(2)(a) | 1 | 21 September 2023 | APP-141 |
| ES Figure 16.17 Modelled change in Hs for 50-yr eave event from east (top) and southeast (bottom) | TR030008/APP/6.3 | 5(2)(a) | 1 | 21 September 2023 | APP-142 |





| Document Title | Application Document Reference | APFP Reference | Version | Submission Date | Planning Inspectorate Document Reference |
|--|--------------------------------|-------------------|---------|----------------------|---|
| ES Figure 17.1 Water Framework Directive ("WFD") bodies | TR030008/APP/6.3 | 5(2)(a) | 1 | 21 September 2023 | APP-143 |
| ES Figure 17.2 WFD Protected Areas | TR030008/APP/6.3 | 5(2)(a) | 1 | 21 September 2023 | APP-144 |
| ES Figure 17.3 Water Sampling Locations | TR030008/APP/6.3 | 5(2)(a) | 1 | 21 September 2023 | APP-145 |
| ES Figure 18.1 Site Location Plan | TR030008/APP/6.3 | 5(2)(a) | 1 | 21 September 2023 | APP-146 |
| ES Figure 18.2 Environment Agency Flood Map for Planning | TR030008/APP/6.3 | 5(2)(a) | 1 | 21 September 2023 | APP-147 |
| ES Figure 18.3 Environment Agency Surface Water Flooding | TR030008/APP/6.3 | 5(2)(a) | 1 | 21 September 2023 | APP-148 |
| Figure 18.4 WFD Water Bodies within ZOI | TR030008/APP/6.3 | 5(2)(a) | 1 | 21 September 2023 | APP-149 |
| ES Figure 18.5 WFD Baseline Screening Sampling Locations | TR030008/APP/6.3 | 5(2)(a) | 1 | 21 September 2023 | APP-150 |
| ES Figure 21.1 Superficial Geology and Artificial Geology | TR030008/APP/6.3 | 5(2)(a) | 1 | 21 September 2023 | APP-151 |
| ES Figure 21.2 Bedrock Geology | TR030008/APP/6.3 | 5(2)(a) | 1 | 21 September 2023 | APP-152 |





| Document Title | Application Document Reference | APFP Reference | Version | Submission Date | Planning Inspectorate Document Reference |
|--|--------------------------------|-------------------|---------|----------------------|---|
| ES Figure 21.3 Groundwater Features | TR030008/APP/6.3 | 5(2)(a) | 1 | 21 September 2023 | APP-153 |
| ES Figure 21.4 West Site Constraints Plan | TR030008/APP/6.3 | 5(2)(a) | 1 | 21 September 2023 | APP-154 |
| ES Figure 21.5 East Site Constraints Plan | TR030008/APP/6.3 | 5(2)(a) | 1 | 21 September 2023 | APP-155 |
| ES Figure 21.6 Source Protection Zones | TR030008/APP/6.3 | 5(2)(a) | 1 | 21 September 2023 | APP-156 |
| ES Figure 21.7 Agricultural Land Classification | TR030008/APP/6.3 | 5(2)(a) | 1 | 21 September 2023 | APP-157 |
| ES Figure 21.8 Previous Ground Investigations | TR030008/APP/6.3 | 5(2)(a) | 1 | 21 September 2023 | APP-158 |
| ES Figure 23.1 Economic Receptors within the Site Boundary | TR030008/APP/6.3 | 5(2)(a) | 1 | 21 September 2023 | APP-159 |
| ES Figure 23.2 Socio Economic Receptors within 500m of the Site Boundary | TR030008/APP/6.3 | 5(2)(a) | 1 | 21 September 2023 | APP-160 |
| ES Figure 23.3 Socio-Economic Receptors within 5km of the Site Boundary (Primary Healthcare) | TR030008/APP/6.3 | 5(2)(a) | 1 | 21 September 2023 | APP-161 |





| Document Title | Application Document Reference | APFP Reference | Version | Submission Date | Planning Inspectorate Document Reference |
|--|--------------------------------|-------------------|---------|----------------------|---|
| ES Figure 23.4 Lower Super Output Areas - North East Lincolnshire 001A & North East Lincolnshire 007A | TR030008/APP/6.3 | 5(2)(a) | 1 | 21 September 2023 | APP-162 |
| ES Figure 23.5 North East Lincolnshire Local Authority Area | TR030008/APP/6.3 | 5(2)(a) | 1 | 21 September 2023 | APP-163 |
| ES Figure 23.6 Access to Sea Wall | TR030008/APP/6.3 | 5(2)(a) | 1 | 21 September 2023 | APP-164 |
| ES Figure 25.1 Cumulative Assessment Long List | TR030008/APP/6.3 | 5(2)(a) | 1 | 21 September 2023 | APP-165 |
| ES Figure 25.2 Cumulative Assessment Short List | TR030008/APP/6.3 | 5(2)(a) | 1 | 21 September 2023 | APP-166 |
| ES Appendix 1.A – Scoping Report | TR030008/APP/6.4 | 5(2)(a) | 1 | 21 September 2023 | APP-167 |
| ES Appendix 1.B – Scoping Opinion | TR030008/APP/6.4 | 5(2)(a) | 1 | 21 September 2023 | APP-168 |
| ES Appendix 1.C – Matters Addressed in Scoping Opinion | TR030008/APP/6.4 | 5(2)(a) | 1 | 21 September 2023 | APP-169 |
| ES Appendix 1.D – Statement of Competence | TR030008/APP/6.4 | 5(2)(a) | 1 | 21 September 2023 | APP-170 |





| Document Title | Application Document Reference | APFP Reference | Version | Submission Date | Planning Inspectorate Document Reference |
|--|--------------------------------|-------------------|---------|----------------------|---|
| ES Appendix 1.E – Glossary and Abbreviations | TR030008/APP/6.4 | 5(2)(a) | 1 | 21 September 2023 | APP-171 |
| ES Appendix 2.A – Waste Hierarchy Assessment | TR030008/APP/6.4 | 5(2)(a) | 1 | 21 September 2023 | APP-172 |
| ES Appendix 2.B - Lighting Assessment Report | TR030008/APP/6.4 | 5(2)(a) | 1 | 21 September 2023 | APP-173 |
| ES Appendix 2.C – Hydrogen Production Process | TR030008/APP/6.4 | 5(2)(a) | 1 | 21 September 2023 | APP-174 |
| ES Appendix 6.A - Construction Phase Assessment Method | TR030008/APP/6.4 | 5(2)(a) | 1 | 21 September 2023 | APP-175 |
| ES Appendix 6.B Operational Phase Assessment Method | TR030008/APP/6.4 | 5(2)(a) | 1 | 21 September 2023 | APP-176 |
| ES Appendix 7.A – Baseline Noise Monitoring Information | TR030008/APP/6.4 | 5(2)(a) | 1 | 21 September 2023 | APP-177 |
| ES Appendix 7.B - Construction Sound Levels and Assumptions | TR030008/APP/6.4 | 5(2)(a) | 1 | 21 September 2023 | APP-178 |
| ES Appendix 7.C - Operational Noise Model Information | TR030008/APP/6.4 | 5(2)(a) | 1 | 21 September 2023 | APP-179 |
| ES Appendix 8.A - Ecological Impact Assessment Methods | TR030008/APP/6.4 | 5(2)(a) | 1 | 21 September 2023 | APP-180 |





| Document Title | Application Document Reference | APFP Reference | Version | Submission Date | Planning Inspectorate Document Reference |
|--|--------------------------------|------------------------|---------|----------------------|---|
| ES Appendix 8.B - Preliminary Ecological Appraisal Report | TR030008/APP/6.4 | 5(2)(a) and 5(2)(l) | 1 | 21 September 2023 | APP-181 |
| ES Appendix 8.C - Bat Survey Report | TR030008/APP/6.4 | 5(2)(a) and 5(2)(l) | 1 | 21 September 2023 | APP-182 |
| ES Appendix 8.D - Otter and Water Vole Survey Report | TR030008/APP/6.4 | 5(2)(a) and 5(2)(l) | 1 | 21 September 2023 | APP-183 |
| ES Appendix 8.E - Great Crested Newt Survey Report | TR030008/APP/6.4 | 5(2)(a) and 5(2)(l) | 1 | 21 September 2023 | APP-184 |
| ES Appendix 8.F – Arboricultural Impact Assessment | TR030008/APP/6.4 | 5(2)(a) and 5(2)(l) | 1 | 21 September 2023 | APP-185 |
| ES Appendix 9.A - Benthic Survey Report | TR030008/APP/6.4 | 5(2)(a) | 1 | 21 September 2023 | APP-186 |
| ES Appendix 9.B - Underwater Noise Assessment | TR030008/APP/6.4 | 5(2)(a) and 5(2)(l) | 1 | 21 September 2023 | APP-187 |
| ES Appendix 10.A - Baseline Ornithology Data | TR030008/APP/6.4 | 5(2)(a) | 1 | 21 September 2023 | APP-188 |
| ES Appendix 11.A – Traffic Collision Data | TR030008/APP/6.4 | 5(2)(a) | 1 | 21 September 2023 | APP-189 |






| Document Title | Application Document Reference | APFP Reference | Version | Submission Date | Planning Inspectorate Document Reference |
|--|--------------------------------|-------------------|---------|----------------------|---|
| ES Appendix 11.B – Traffic and Transport Cumulative Effects Assessment | TR030008/APP/6.4 | 5(2)(a) | 1 | 21 September 2023 | APP-190 |
| ES Appendix 12.A - Navigational Risk Assessment | TR030008/APP/6.4 | 5(2)(a) | 1 | 21 September 2023 | APP-191 |
| ES Appendix 12.B – Ship Navigation Simulation Survey | TR030008/APP/6.4 | 5(2)(a) | 1 | 21 September 2023 | APP-192 |
| ES Appendix 13.A - Landscape and Visual Assessment Methodology | TR030008/APP/6.4 | 5(2)(a) | 1 | 21 September 2023 | APP-193 |
| ES Appendix 13.B - Landscape Character Baseline | TR030008/APP/6.4 | 5(2)(a) | 1 | 21 September 2023 | APP-194 |
| ES Appendix 14.A – Historic Environment Events Register | TR030008/APP/6.4 | 5(2)(a) | 1 | 21 September 2023 | APP-195 |
| ES Appendix 14.B – Heritage Assets Register | TR030008/APP/6.4 | 5(2)(a) | 1 | 21 September 2023 | APP-196 |
| ES Appendix 14.C - Archaeology and Cultural Heritage Desk-based Assessment | TR030008/APP/6.4 | 5(2)(a) | 1 | 21 September 2023 | APP-197 |
| ES Appendix 14.D - Heritage Standards and Guidance | TR030008/APP/6.4 | 5(2)(a) | 1 | 21 September 2023 | APP-198 |





| Document Title | Application Document Reference | APFP Reference | Version | Submission Date | Planning Inspectorate Document Reference |
|---|--------------------------------|-------------------|---------|----------------------|---|
| ES Appendix 14.E - Written Scheme of Investigation for GI Watching Brief, Geoarchaeological Boreholes, Geophysical Survey and Archaeological Trial Trenching | TR030008/APP/6.4 | 5(2)(a) | 1 | 21 September 2023 | APP-199 |
| ES Appendix 14.F - Report on Trial Trench Evaluation | TR030008/APP/6.4 | 5(2)(a) | 1 | 21 September 2023 | APP- <u>200</u> 201 |
| ES Appendix 14.G – Report on Geoarchaeological Survey and monitoring of Geotechnical Investigations | TR030008/APP/6.4 | 5(2)(a) | 1 | 21 September 2023 | APP- <u>201</u> 202 |
| ES Appendix 14.H - Report on Geophysical Survey and Monitoring of Geotechnical Investigations | TR030008/APP/6.4 | 5(2)(a) | 1 | 21 September 2023 | APP- <u>202</u> 203 |
| ES Appendix 15.A - Marine Archaeology Technical Report | TR030008/APP/6.4 | 5(2)(a) | 1 | 21 September 2023 | APP- <u>203</u> 20 4 |
| ES Appendix 15.B – Outline Marine Archaeological Written Scheme of Investigation | TR030008/APP/6.4 | 5(2)(a) | 1 | 21 September 2023 | APP- <u>204</u> 205 |
| ES Appendix 16.A – Numerical Calibration Report | TR030008/APP/6.4 | 5(2)(a) | 1 | 21 September 2023 | APP- <u>205</u> 206 |





| Document Title | Application Document Reference | APFP Reference | Version | Submission Date | Planning Inspectorate Document Reference |
|--|--------------------------------|-------------------|---------|----------------------|---|
| ES Appendix 16.B - Geophysical Survey Report | TR030008/APP/6.4 | 5(2)(a) | 1 | 21 September 2023 | APP- <u>206</u> 207 |
| ES Appendix 16.C –AWAC Deployment: Hydrodynamic Study | TR030008/APP/6.4 | 5(2)(a) | 1 | 21 September 2023 | APP- <u>207</u> 208 |
| ES Appendix 17.A – Water Framework Directive Compliance Assessment | TR030008/APP/6.4 | 5(2)(a) | 1 | 21 September 2023 | APP- <u>208</u> 209 |
| ES Appendix 18.A - Flood Risk Assessment | TR030008/APP/6.4 | 5(2)(e) | 1 | 21 September 2023 | APP- <u>209</u> 210 |
| ES Appendix 18.B - Drainage Strategy | TR030008/APP/6.4 | 5(2)(a) | 1 | 21 September 2023 | APP- <u>210211</u> |
| ES Appendix 18.C - Water Quality Sampling 2023 | TR030008/APP/6.4 | 5(2)(a) | 1 | 21 September 2023 | APP- <u>211</u> 212 |
| ES Appendix 19.A – Greenhouse Gas (GHG) Assessment | TR030008/APP/6.4 | 5(2)(a) | 1 | 21 September 2023 | APP- <u>212</u> 213 |
| ES Appendix 19.B - Climate Change Resilience (CCR) Assessment | TR030008/APP/6.4 | 5(2)(a) | 1 | 21 September 2023 | APP- <u>213214</u> |
| ES Appendix 19.C – In- Combination Climate Change Impact (ICCI) Assessment | TR030008/APP/6.4 | 5(2)(a) | 1 | 21 September 2023 | APP- <u>214215</u> |





| Document Title | Application Document Reference | APFP Reference | Version | Submission Date | Planning Inspectorate Document Reference |
|--|--------------------------------|-------------------|---------|----------------------|---|
| ES Appendix 21.A - Agricultural Land Classification Survey Report | TR030008/APP/6.4 | 5(2)(a) | 1 | 21 September 2023 | APP- <u>215</u> 216 |
| ES Appendix 21.B - Phase II Ground Investigation Interpretative Report | TR030008/APP/6.4 | 5(2)(a) | 1 | 21 September 2023 | APP- <u>216217</u> |
| ES Appendix 21.C - Outline Remediation Strategy | TR030008/APP/6.4 | 5(2)(a) | 1 | 21 September 2023 | APP- <u>217</u> 218 |
| ES Appendix 25.A - Cumulative Effects Assessment Long List | TR030008/APP/6.4 | 5(2)(a) | 1 | 21 September 2023 | APP- <u>218219</u> |
| ES Appendix 25.B - Cumulative Effects Assessment Short List | TR030008/APP/6.4 | 5(2)(a) | 1 | 21 September 2023 | APP- <u>219</u> 220 |
| ES Appendix 25.C – Assessment of Cumulative Effects | TR030008/APP/6.4 | 5(2)(a) | 1 | 21 September 2023 | APP- <u>220221</u> |
| Outline Construction Environmental Management Plan | TR030008/APP/6.5 | 5(2)(a) | 1 | 21 September 2023 | APP- <u>221</u> 222 |
| Outline Decommissioning Environmental Management Plan | TR030008/APP/6.6 | 5(2)(a) | 1 | 21 September 2023 | APP- <u>222</u> 223 |
| Outline Construction Traffic Management Plan | TR030008/APP/6.7 | 5(2)(a) | 1 | 21 September 2023 | APP- <u>223</u> 22 4 |





| Document Title | Application Document Reference | APFP Reference | Version | Submission Date | Planning Inspectorate Document Reference |
|--|--------------------------------|----------------------------|---------|----------------------|---|
| Outline Woodland Compensation Strategy | TR030008/APP/6.8 | 5(2)(a) | 1 | 21 September 2023 | APP- <u>224</u> 225 |
| Outline Landscape and Ecology Management Plan | TR030008/APP/6.9 | 5(2)(a) | 1 | 21 September 2023 | APP- <u>225</u> 226 |
| Section 7: Other Documents | | | | | |
| Planning Statement | TR030008/APP/7.1 | 5(2)(p), 5(2)(q) & 6(3) | 1 | 21 September 2023 | APP- <u>226</u> 227 |
| Planning Statement Appendix A: Project Accordance with National Policy Statement for Ports | TR030008/APP/7.1 | 5(2)(q) | 1 | 21 September 2023 | APP- <u>227</u> 228 |
| Planning Statement Appendix B: Marine Plan Accordance | TR030008/APP/7.1 | 5(2)(q) | 1 | 21 September 2023 | APP- <u>228229</u> |
| Planning Statement Appendix C: Project Accordance with North East Lincolnshire Local Plan | TR030008/APP/7.1 | 5(2)(q) | 1 | 21 September 2023 | APP- <u>229</u> 230 |
| Planning Statement Appendix D: Planning History and Land Use Designations | TR030008/APP/7.1 | 5(2)(q) | 1 | 21 September 2023 | APP- <u>230</u> 231 |
| Planning Statement Appendix E: Government documents that support Net Zero | TR030008/APP/7.1 | 5(2)(q) | 1 | 21 September 2023 | APP- <u>231</u> 232 |





| Document Title | Application Document Reference | APFP Reference | Version | Submission Date | Planning Inspectorate Document Reference |
|--|--------------------------------|-------------------------------|---------|----------------------|---|
| Planning Statement Appendix F: Harbour Improvement Statement | TR030008/APP/7.1 | 5(2)(p), 5(2)(q) & 6(3)(a) | 1 | 21 September 2023 | APP- <u>232</u> 233 |
| Planning Statement Appendix G: Design Evolution | TR030008/APP/7.1 | 5(2)(q) | 1 | 21 September 2023 | APP- <u>233</u> 23 4 |
| Schedule of Mitigation and Monitoring | TR030008/APP/7.2 | 5(2)(q) | 1 | 21 September 2023 | APP- <u>234</u> 235 |
| Without Prejudice Shadow Habitats Regulations Assessment (HRA) Derogation Report | TR030008/APP/7.3 | 5(2)(q) | 1 | 21 September 2023 | APP- <u>235</u> 236 |
| Consents and Agreements Position Statement | TR030008/APP/7.4 | 5(2)(q) | 1 | 21 September 2023 | APP- <u>236</u> 237 |
| Statutory Nuisances Statement | TR030008/APP/7.5 | 5(2)(f) | 1 | 21 September 2023 | APP- <u>237</u> 238 |
| Shadow Habitats Regulations Assessment | TR030008/APP/7.6 | 5(2)(g) | 1 | 21 September 2023 | APP- <u>238</u> 239 |
| Utilities Statement | TR030008/APP/7.7 | 5(2)(q) | 1 | 21 September 2023 | APP- <u>239</u> 240 |
| Equality Impact Assessment | TR030008/APP/7.8 | 5(2)(q) | 1 | 21September 2023 | APP- <u>240</u> 241 |





| Document Title | Application Document Reference | APFP Reference | Version | Submission Date | Planning Inspectorate Document Reference |
|---|--------------------------------|-------------------|---------|---------------------------------------|--|
| Sediment Contamination Data | TR030008/APP/7.9 | 5(2)(q) | 1 | 21 September 2023 | APP- <u>241</u> <u>242</u> (Part 1) and APP- <u>242</u> <u>243</u> (Part 2) |
| Sampling Plan | TR030008/APP/7.10 | 5(2)(q) | 1 | 21 September 2023 | APP- <u>243</u> 244 |
| Section 8: Pre-Examination | | | | | |
| Letter responding to Section 51 Advice to the Applicant [PD-003] dated 19 October 2023 and Section 55 Checklist [PD-001] | TR030008/APP/8.1 | N/A | 1 | 19 December 202303 January 2024 | AS-007 |
| HM Land Registry Official Copy of Applicant's Title | TR030008/APP/8.2 | N/A | 1 | 19 December 2023 | AS-004 |
| HM Land Registry Official Copy of Title Plan of Applicant's Title | TR030008/APP/8.2 | N/A | 1 | 19 December 202303 January 2024 | AS-005 |
| HM Land Registry Supplementary Plan | TR030008/APP/8.2 | N/A | 1 | 19 December 2023 | AS-006 |
| Environmental Statement Table of Contents | TR030008/APP/6.0 | N/A | 1 | 19 December 2023 | AS-015 |
| Applicant's Response to the Rule 6 Letter | TR030008/APP/8.3 | <u>N/A</u> | 1 | 6 February 2024 | |





Immingham Green Energy Terminal Guide to the Application

| Document Title | Application Document Reference | APFP Reference | Version | Submission Date | Planning Inspectorate Document Reference |
|---|--------------------------------|--------------------|---------|------------------------------|---|
| Applicant's Proposed Itinerary for Familiarisation of Site Inspection 1 ("FSI1") | TR030008/APP/8.4 | <u>5(2)(q)</u> | 1 | 6 February 2024 | |
| Unmanned Drone Footage of Land within Order Limits and Marine and Landside Areas Adjacent to the Order Limit | TR030008/APP/8.5 | <u>N/A</u> | 1 | 6 February 2024 | |
| Applicant's Schedule of Changes to the Draft Development Consent Order Excerpts from Updated Draft DCO | TR030008/APP/8. <u>6</u> 3 | <u>5(2)(q)</u> N/A | 1 | 6 February03 January 2024 | |
| Table of Errata | TR030008/APP/8.7 | <u>N/A</u> | 1 | 6 February 2024 | |